## BOREWELL POINT






Fig., Geotagged Pictures of Borewell

## WATER TANKS


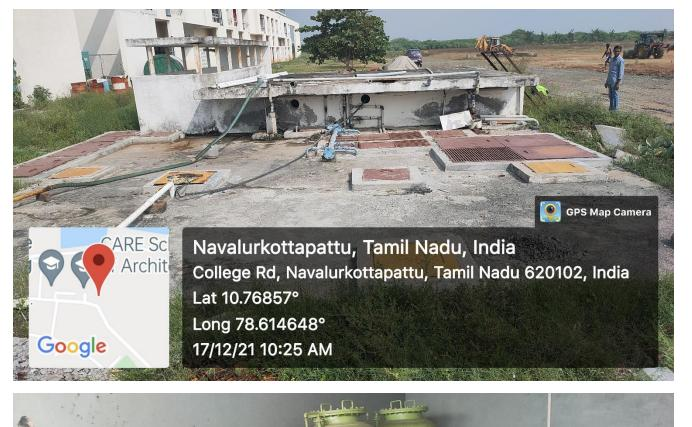


Fig., Geotagged Pictures of Water Tanks and motors

## EFFLUENT TREATMENT PLANT & SPRINKLER SYSTEM





Navalurkottapattu, Tamil Nadu, India College Rd, Navalurkottapattu, Tamil Nadu 620102, India Lat 10.768768° Long 78.614677° 17/12/21 10:26 AM

•

**GPS Map Camera** 






Fig., Geotagged Pictures of Effluent Treatment Plant and Sprinklers